Source Document Log Source Document Discrepancy Log

Drain: JR CULLAS DRAIN

	AS BUNUTS BAND	79205-98200 3-1-90		ASQUINTS	IN LENGTHS. AS BUILT SHOULS PIPE AS KUISTING, BUT WAL NUTSHOW AS REQUARDO IN MERIOINAN CORNERS -PHASE
<i>Bathy 2</i>	SURVERIES REPORT	10-21-93		SURVEYOR'S REMAS	FUR REPORT DOLS NOT SHOW 21" PIAR FROM STR 707 TO 600
					ON' SUR, ARPORT (CORRECT ON AS BUILDS),
	Barto	3-1-90			,
ECTION 1	ASEURSS	79205-90100		ASBUNCS	AS BUTTS ARE CHEREUT. ALSO, EN" PIPELENUSSE INCORRECT
VESTOAPK AT SPRINGMIL	SURVEYOR'S REPORT	10-21-93		SURVEYOR'S REPORT	LENGTH FOR 4"+6" SD ARE INCORRED ON SUR, REPORT
	ASBUILTS	3717-0901			
	PERFORMANCE BOND	BZ 96 29 99			30" (290')
BLVD. RECOCRETING	el M	8-14-2003			CHANGE IN POND OUTLET 36"XZ
MORIDIAN CORLERS	SURVEYOR'S REPORT	11-18-1999			PLANS SHOW ~ 480'. FINAL REPORT MOREA DITCH DOESN'T LIST CHANGE DUE TO
·	HORK ORDER	40-95-131	BREATHERS (\$)		
<u>.</u>	REAL PROFICE	SHT 14 OF 79205-900	200	SURVEYOR'S REPORTS	
······	BIND				NOT MATCH ASBUILTS
· · · · · · · · · · · · · · · · · · ·	ASBUILTS	89311-00000		-> SURVEYOR'S REPORT	TS PIPE LELGTHS FOR 21", 15" 24" \$ 27" D
		7-28-1995.			
ham, CROSSILLA West	Ŧ " "	9-12-1988 -			
MERIDIANI CORNERSI	SURVEYOR'S REPORT	8-5-1988			
ORIGE MAR	REVIEWERS' REPORT	4-1-1890			Distributioy
Main/Arm Name	Name	Document ID	Info From Document	Document w/ Discrepancy	Description of Discrepancy
<u> </u>	Document	Dooumont			If Applicable

ONE,

SURVEN REPORT DOLS NOT SHOW CORRECT LENGTH FOR SSD.


50

This copy printed from the Digital Archive of the Hamilton County Surveyor's Office; One Hamilton Co. Square, Ste. 188, Noblesville, In 46060

Drain: J.R. COLLINS	Drain #: 88
Improvement/Arm: Mand, Anms1 :2	
Operator: J. LWINGSTON	
Drain Classification: Urban/Rural	

GIS Drain Input Checklist

- Pull Source Documents for Scanning
- Digitize & Attribute Tile Drains
- Digitize & Attribute Storm Drains
- Digitize & Attribute SSD
- Digitize & Attribute Open Ditch
- Stamp Plans
- Sum drain lengths & Validate
- Enter Improvements into Posse
- Enter Drain Age into Posse
- Sum drain length for Watershed in Posse
- Check Database entries for errors







This copy printed from the Digital Archive of the Hamilton County Surveyor's Office; One Hamilton Co. Square, Ste. 188, Noblesville, In 46060

<u>Gasb 34 Footages for Historical Cost</u> <u>Drain Length Log</u>


Drain-Improvement: JR COULAS

Drain Type:	Size:	Length	Length	Length	Maria (PAS)	In the second second
		- <u> (</u>	(DB Query)	Reconcile	Price:	Cost:
TILE	6"	600'	600'		1.=/14	600
	8"	200'	200'		2:=14	400 · == 400 · ==
	·					· · · · · · · ·
OPEN DITCH		. 85 '	85'		19.55/16	\$ 1661.75
Ann 1 - TILE	5''	1500'	1500		1.==/if	150000
			· · · · · · · · · · · · · · · · · · ·			
Anm 2. TILE	5"	1240'	1240'		1:=/1f	1240.00
					<u> </u>	1040
••						
	Sum:	3625	3625'		4	\$ 5401.15

Final Report:_____

Comments:

No. IN THE MATTER OF R. Mollins Aite 1 Oclock REPORT OF DITCH VIEWERS, COMMISSIONERS' COURT. Contractor of the second secon Nol N 16. 18.90 Filed T, Johns Auditor. ECB5 Printing CF, Indianapolis. ECB5 P473 Ř



Julius & Report of COUNTY, INDIANA: TO THE HONORABLE BOARD OF COMMISSIONERS OF ighterrow , to view a drain described in the Term, 18 We, the undersigned, appointed by this Court, at its allins Ich and others. , by certified copy of a petition and order of Court for a (Rt handed us by the Auditor, would represent that according to said order we, on the day named therein, to-wit: the day, a civil engineer, made an accurate o, in company with . 18 offrom its source to its outlet. A plat of said is filed herewith survey of the line of said proposed We caused stakes to be set along said line, each one hundred feet, numberincluding the survey by the engineer, marked "Exhibit ing down stream, as shown by plat. We also made a computation of the total number of cubic yards of earth to be removed from said drain, and estimated the total cost for the construction of the work at Twe I undred Nevery One are I Dollars. We also 100 apportioned and set apart to each parcel of land a share of said work in proportion to the benefits received, all of which will fully appear by a tabular statement in this report. We have also set out by a statement below, the names of the owners of lands benefited with a description of each tract of land, and the amount assessed against each tract. The depth of cut, the width at bottom, and width at top along said drain is also After a full and careful view and examination, we are of the opinion that the drain as shown in a tabular statement in this report. located by the survey will be of Public Uthelity, a banefit to health, and will herefit Highney and me helieve the hundfils will be more the The manin detich commences , thads mest of 2 1/4 of the on My Section 24 Township 15 B eval - M Same nor of OY - thing 8 32 /20 8 glo m 500 friet - the u 8 23 W 1000 pul 3. Yastmunich & 33 W. 600 think 8.28° W 180 feel - think 8. 8 800 feel - 6.150 Thene . HOO ful O mest - 5-25 ful there S. 8° WHOO pet there Stis M. 300 pet three 8.20° W 150 pet fet 8 33 there & 2° 2, 5-50 feel there & 10° E 400 feel terminaling about 110 rds East and 22 rds & of the MM comme of becken 35° gp 18 13 's The following statement shows who are benefited, the lands thereof and assessment thereon, location. length of each share, amount of

assessments, amount of benefits, amount of dirt to be removed from each share, price thereof per cubic yard, and total cost of each share:

an a										
NAMES OF OWNERS.	DESCRIPTI	ON OF LANDS.	Section. Township. Ruge.	A res Assessed.	E ths Assessed Ares Benefited.	Amount of Benefits.	Amount of seessments.	Cubic Yards to be Removed.	Price per Cubic Yard,	Cost of Construction of Share.
Day Toronship Publi	e Highway	5 m Quit	26183			30,00	44+77 to 49 = 42	, 105	12/2	* 3 ,5.7 o 1
Olay Toronship Publi Marianna Broron Dame	0 A End W/2 Dr: 1/4	NW 114 AW1/4	26183	40	5 35	9.00	33+14 to44477-11	,3-199	антония (1978) то село на село На село на село	146.45-2
Jodefoh Opermace	NW DE1/4	Am	26 18 3 26 18 3		- 35 14	81.00)				and the second sec
Dame	12/4		26183		26	90.00	24491 t 33+14 - 8			10620 3
George Catterson	S.S.		26183			81.00	17+58 to 24191 - 73			69.37 4
Harrold -	Are'/4	• •	-26183			22,50				19.276
In. W. W. Whorkson	NW14	NEY,	26183	Ho	OutLet	13.50	6788 to 8456 - 17	8 - 24	н И П. И.	11.577

w. W. M-M 11 NN42618 3 40- 20 45.00 O to 6+88-688-99 , 38.54 8 John R Galeino AZ 14 Jaue Hinshaw AD # 5396 5 \$ 4.71.00 471/4 26183 40. 6 63.00 11+27 & 17+58-631-117 Estimated Cost Main Dilch For an I=1. MU1/1 26 18 3 40 7 25:00 9+76 615. - 524 - 65 Que Hinshow N/2 A/2 " 22.4511 Henry Harrold Dru 1/4 Leo. W. Mc Whorter M-" 24.69 12 AZ 26 183 146 10 27.50 442869476-548-77 AZ 26 183 40 5 2000 0 to 4428-428-51-A2 26 (83 Ho 5 2000 " 17.96/3 \$ 65.10 Estimated Cost arm 1=1. For ann Nº2. Gro. Catterson A/2 A/2 Henry Harrold Arw NW 26 18 3. Ho 8 35.00 6+3 to 13- 297- 95/2 " 31.08 9 NE 26 18 3 Ho 10 27 50 0 to 643-603 = 66/2 " 244210 Estimated Cost arm N-2 \$55.50

"Viewers' Report of - J. R. Loveins Ditch, TABULAR STATEMENT OF STATIONS, WIDTH, DEPTH, LENGTH, ETC. WIDTH AT BOTTOM. WIDTH AT TOP. DEPTH OF CUT. STATIONS. WIDTH OF CLEARING OF TIMBER. FEET. INCHES. TENTHS. FEET. INCHES. We also recommend an area, described as follows, and designated as term No Commencing about to rado last and "It rodo north of the Arcorner of the Arr 1/ of the NE 1/4 Arc. 26 Fp. 18 R 3. E. Running Thence \$ 72/2 W 200 Just. Thence S52/2 W 110 feet Thence & 27 W 390 fait. Thence & 56 m 100 feet. Thence \$ 68 % 300 feel? Thence \$ 61.W 300 feet Thence 257 Wroofset. Lemmating in main diech at State No 6. Also an arm described as follows, and designated as iArm Ne2. Commencing about 40 rodo North & 30 rodo east of the preomer of the NEUL Sec- 26. Fp. 18 R3 E. Running then ce 184 W 140. Thence So'2 W 260 fret. Thence S73 W 500 fret. Thence D53 W 400 feet. Temmaling in Main ditch at. Stala Ne 12. The timber to be deadened 20 feet from ditch on either Dide to be done by the persons owning the land. The bollow of ditch to be werely surfaced, tile laid and to be inspected by the Engineer before being covered. All stork to be done in a mort man like memer and to the a couptance of the county Surveyor GENERAL SPECIFICATIONS AND SUGGESTIONS. The length of the ditch as located is The fall of the established grade is $\frac{10}{100}$ s set, from Station 0 to Station 27 - , is $\frac{35}{100}$ feet, 27 to 49. fall in arm te, is a foot in 100 fat from O to 4. and 5%00 from it to 15 The total fall is 18/2feet to the Main DIch score " .. & arm to 1 1500 F · · · · · · 10 « « h. « No.2. y is no a Said Main Ditch is to be Tiled with Le One vow bunch Lile From \odot lo u 1 11 (2)S n n 6 lo 12 えん 12 a lo a lo 41 L. Baance to be an ofen ditch spotwide in bottom and Ande Alagres to be 1 to 1 or 4 5th Alagre. All Earth removed to be deformted not meaner than two fact from break of banks. An to 1. Lobe Liled with one now sin the u u 2 . u e u c u c . . We found it necessary to supply the services of the engineer to assist in making this report Previewers S. H. Hanbrengh M. H. Emig day of And Auditor Heeverton County. 16 Subscribed and sworn to before me, this

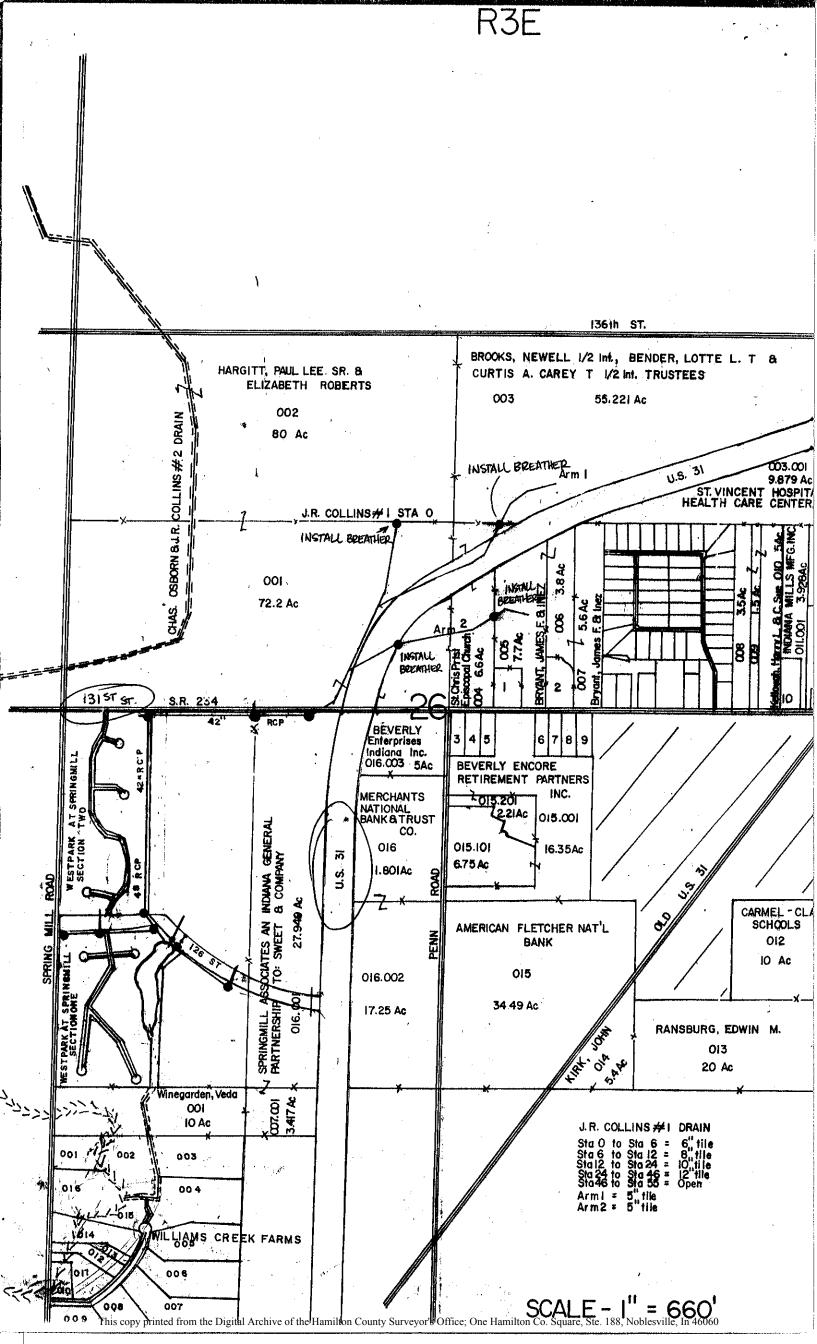
This copy printed from the Digital Archive of the Hamilton County Surveyor's Office, One Hamilton Co. Square, Ste. 188, Noblesville, In 46060

Hamilton County D	rainage Board
Work Order # _ 95-131	
Drain: J.R. COLLINS NO. 1 DRAIN #88	Lithan V Burgi
Date:JUNE 22, 1995	Maintenance V Let
Received By: JERRY LISTON	Political Tourship CLAY
Section: <u>26</u> Township: <u>18</u>	Range: 3
Section: 26 Township: 18 Location by Roads: NORTH OF 131ST STREET - WE	STOFUS.3 THE T
Nature of Repair: LOCATE DRAIN AND INSTALL	BREATHERS JUN 2 1995
Requested by: HAMILTON CO. SURVEYORS OFFIC	HAMILTON COUNTY DRAINAGE BUARD
Requested by: <u>HAMILTON CO. SURVEYORS OFFIC</u> Address of Owner: <u>NOBLESVILE</u>	Phone: 7718-8495
Address of Tenant:	
See Inspector's Notes on Map (Show a	
By:JERRY_LISTON Urgency of Repair:	Date:
	Utilities Location #
INSTALL BREATHER AT STAD ON J. INSTALL BREATHER IN FENCELINE AS INSTALL BREATHER AT U.S. 31 R/W AND B ON ARM 2. PLACE REGULATED DRAIN MARKER NEXT TO	SHOWN ON MAP ON ARM 1. BETWEEN CHURCH AND BRYANT PROPERTIES BREATHERS.
Date: Work Order	# 95-131
– Itemized Claim	
	······································
· · · · · · · · · · · · · · · · · · ·	· · · · · · · · · · · · · · · · · · ·
······································	
Contractor's Comments - <u>See Log Sheet</u>	Total

This copy printed from the Digital Archive of the Hamilton County Surveyor's Office; One Hamilton Co. Square, Ste. 188, Noblesville, In 46060

CONTRACTOR'S DAILY LOG

NAME OF DRAIN AR Collins # Drain 88 Wp# 95-131 7-1-95 - 2 men Hor, truck, Labor × 7 hrs 14'4/6" cap. 7-3-95 - 2 men Hor Truck Labor × 4 hrs DATE: STARTED 7-1-95 COMPLETED COMMENTS: WEATHER AND GROUND CONDITIONS:____ LABOR: HOW MANY WORKERS PER JOB AND NUMBER OF HOURS: I men X 11 hrs = 22 hrs Sabor EQUIPMENT: WHAT AND TIME INVOLVED: 11 hrs dhe 11 his truck MATERIAL USED: 14' of 6" cmp 1 long sandmin UTILTIES LOCATION ID#: COMMENTS: Could not locate tile on west side 1 us 31. Stopped hunting per ferry Xiston's



Drain: JR COLLINS #1	Drain #: <i>8</i> 8
Improvement/Arm: ORIGINAL DRA	
Operator: J. LIVING STON	Date: 11-21-05
Drain Classification: Urban/Rural	Year Installed:

GIS Drain Input Checklist

- Pull Source Documents for Scanning
- Digitize & Attribute Tile Drains
- Digitize & Attribute Storm Drains
- Digitize & Attribute SSD
- Digitize & Attribute Open Ditch
- Stamp Plans
- Sum drain lengths & Validate
- Enter Improvements into Posse
- Enter Drain Age into Posse
- Sum drain length for Watershed in Posse
- Check Database entries for errors

Gasb 34 Footages for Historical Cost Drain Length Log

Drain-Improvement: ______ IR COLUMS - ORIGINAL BRAIN EXTENSION

Drain Type:	Size	Length	Length	Length	Manager and a state of the stat	the effective fields and the difference		
	Size:	<u> </u>	(DB Query)	Reconcile	Price:	Cost:		
OPEN DITCH		649'	649'		19.55/14			
						12001		
		·····						
CMPA	71×47	50'	58'		33·58/14	1694.00		
		·						
			· · · · · · · · · · · · · · · · · · ·					
	Sum:	699'	699'	l	L	\$ 14301.35		

Final Report: 699

Comments:

THIS EXTENSION WAS RECOMMENDED IN THE SURVEYORS INITIAL REPORT FOR BOTH SECTIONS OF WESTPARK & SPRING MILL, MERIPIRAL CORNERS PHASE I HAMILTON CRUSSING WEST PHOSE IT AND THE MERIAIAN CURNERS BLUD NELOCATIONS ANTED 9-12-1988. THE ETENSION WAS CONFIRMED IN THE EINTAL REPORT FOR WESTPACK AT SPRINGMILL SECTIONS I AND 2 DATEO 10-21-93.